## Fords over the Rapidan, 1864

The following are photographed sections of the *1864 Gilmer Map of Orange County* which show numerous fords over the Rapidan River in Orange County.

The map originated during the Civil War from: :

"The Confederate Engineer Bureau in Richmond, VA. General J.F. Gilmer, Chief Engineer --Presented to--The Virginia Historical Society By his only daughter, Mrs. J.F. Miris, Savannah, GA."<sup>1</sup>

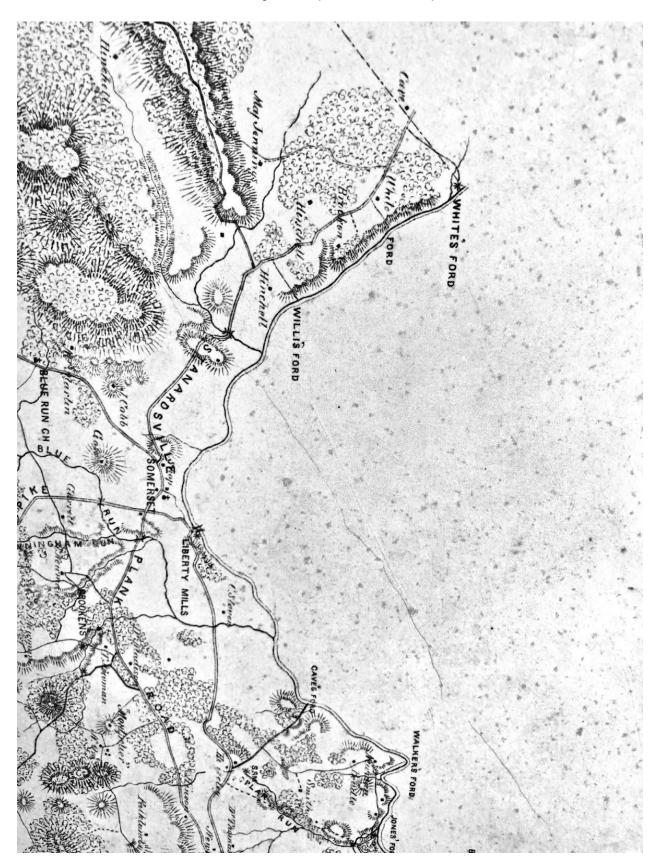
The original is copyrighted and in the possession of the Virginia Historical Society as part of the Jeremy Francis Gilmer Collection.

\*\*\*\*\*

Frequently during the study of Orange County history, it is essential to know the names of various roads, waterways and other geographical features. These photo clips of the Gilmer map provide knowledge of the numerous fords over the Rapidan River during the early days of our county. They are in order and are displayed from the southwest to the northeast. A copy of the Gilmer map in its entirety is found at the Orange County Historical Society.

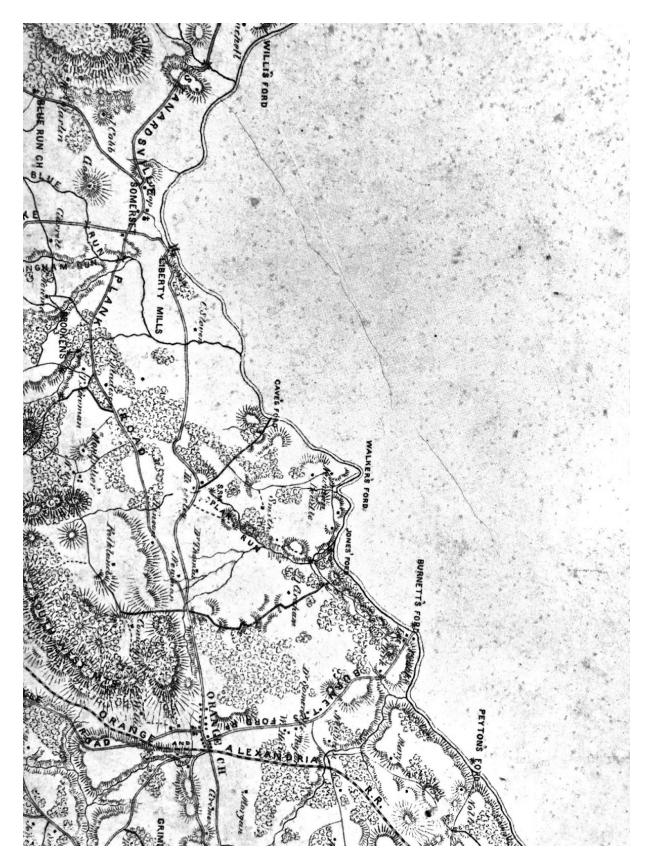
NOTE: The maps below are displayed vertically in order to enlarge them for viewing. If needed by a teacher, horizontal images can be emailed directly. Please contact us at: <u>ochistoryconnections@gmail.com</u>,

<sup>&</sup>lt;sup>1</sup>Major General J.F. Gilmer. "1864 Gilmer Map of Orange County", Virginia Historical Society, 1864.

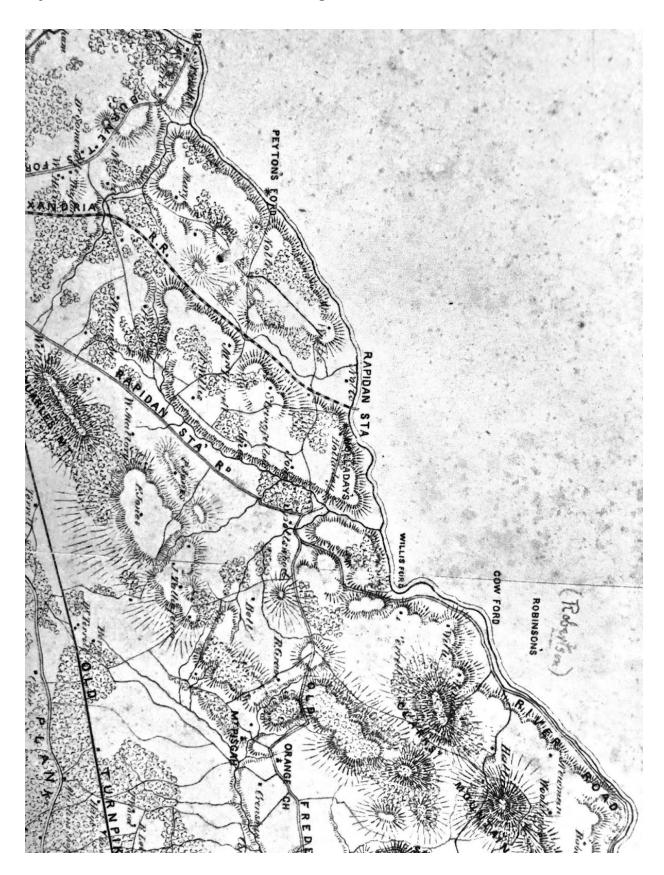


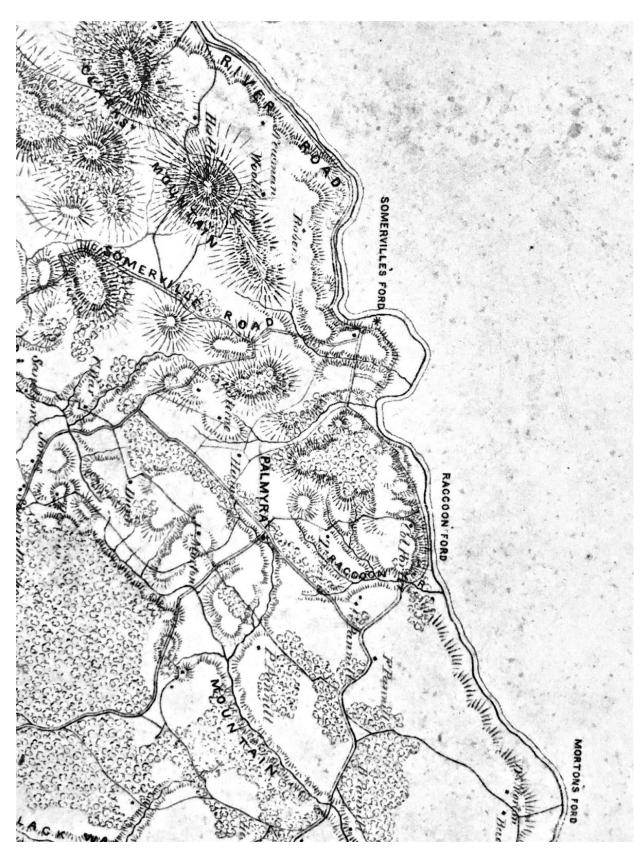
from White's Ford to Liberty Mills (Somerset area) to Walker's Ford

## From Somerset to Peyton's Ford, including area north of the town of Orange [Orange Courthouse]



Peytons Ford north of the town of Orange to River Road around Clark's Mountain





From River Road around Clark's Mountain to Morton's Ford

## From Morton's Ford to Germanna Ford



GERMANNA BILLINGELEYS FORD mi FOR

From Germanna Ford to Wilderness Run

--Photos of sections of the Gilmer map courtesy of Linda Carlto