Historic Maps of Orange County

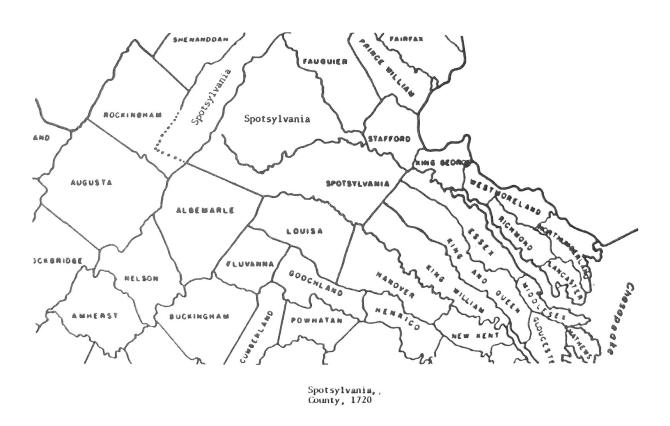
1. The "Up-County" prior to the 1720 formation of Spotsylvania County¹



Area of Spotsylvania County prior to formation, showing Essex, King & Queen and King William counties running "up the country".

¹ Ann Brush Miller, *Historic Roads of Virginia: Orange County Road Orders 1734-1749*, (Charlottesville, Virginia: The Virginia Transportation Research Council, 1984, reprinted1997 by the Orange County Historical Society), p. 3.

2. 1720 and the Formation of Spotsylvania County² (part of which will become Orange County)



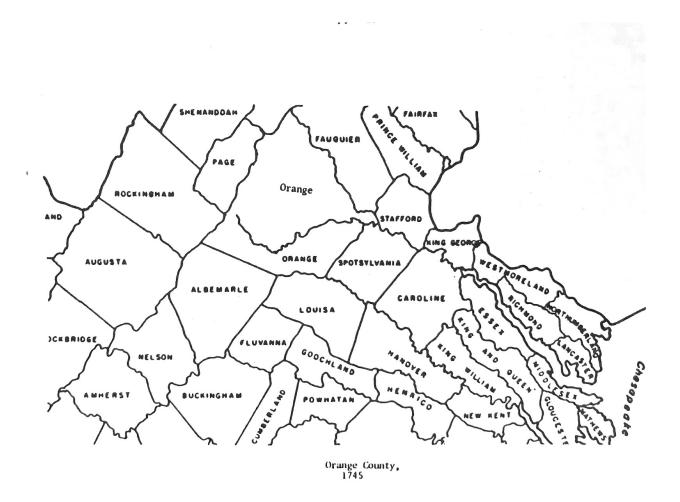
² Ibid.

3. **1734** Orange County which reached beyond the Blue Ridge Mountains³ (westward to the Mississippi River and as far north as parts of Michigan)



³ Ibid.

4. 1745 Map of Orange and neighboring counties⁴



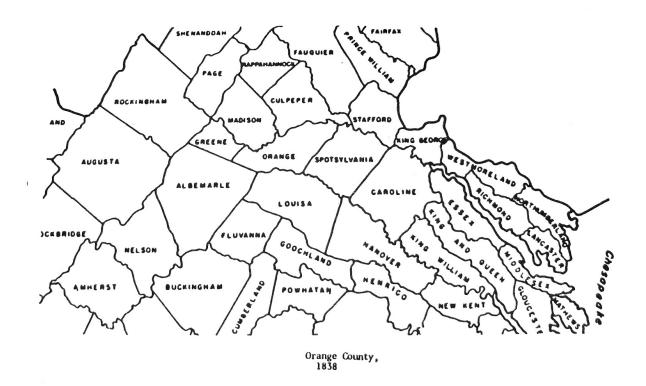
⁴ Ibid.

5. **1748** Map showing Orange County⁵



⁵ *Ibid*., p. 4.

6. **1838** Map of Orange County⁶



⁶ Ibid.